

SW CORNER 30TH AVE & JAMES MOWATT TRAIL, EDMONTON, AB

New LRT, new hospital, new schools, and just as dense as Montreal, Victoria and Toronto. Join us in Heritage Valley.





Arlyn Stoik, Principal 780.429.7552 arlyn.stoik@avisonyoung.com Alison Hansen-Carlson, Associate 780.702.0692 alison.hansen-carlson@avisonyoung.com



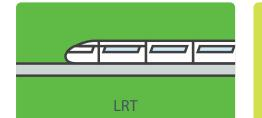
Overview

Situated on 26 acres in the heart of the Heritage Valley district of southwest Edmonton, this new 300,000 square foot development will be the retail destination for over 100,000 residents.

Heritage Valley Town Centre embodies the feel of main street-style shopping along with architecturally appealing store frontage and pedestrian friendly walk ways. Strategically planned landscaping and park like seating areas encourages visitors to shop and walk. The site will be multi-faceted offering both a convenience and destination experience.

Located in one of the most rapidly growing regions of southwest Edmonton with a primary trade area of over 200,000 people upon full build out of entire region. Heritage Valley will to be one of the most densely populated areas outside of the downtown.

The 41st Avenue interchange now connects Heritage Valley and southwest Edmonton to Hwy #2, dramatically improving the access and site traffic to Heritage Valley Town Centre.



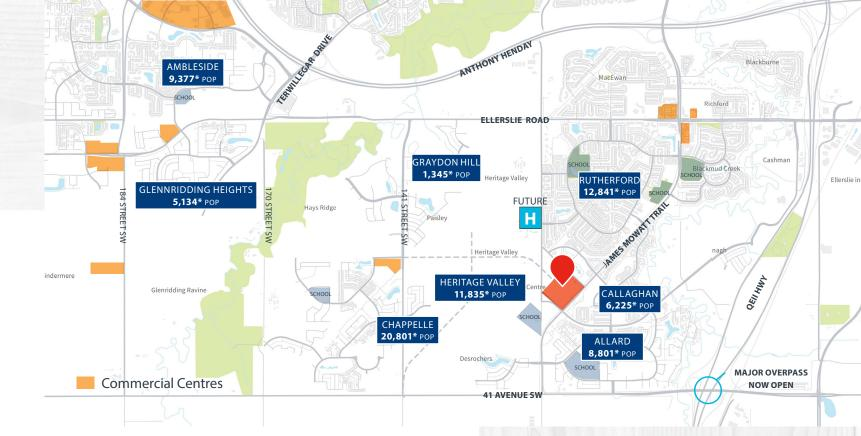
Future LRT directly adjacent within a 1 minute walk, departing every 5 minutes



A new 1,800 student public high school has been announced, with other plans for additional schools.



A new 300-500 bed hospital will be built less than 1km from the centre, with construction to start 2020.



Heritage Valley is expected to be the most densely populated area of Edmonton outside of the downtown core with an estimated 4,369 people per square kilometer. This density will be comparable to Montreal, Victoria and Toronto.



The development will be the social and economic heart of the Heritage Valley and will be the dominant shopping centre in the area servicing 100,000 residents in Heritage Valley and a trade area of over **200,000 people**







IMMEDIATE **TRADE AREA**

2016 population: 67,688

Projected trade area 2019: 127,910



HOUSEHOLD INCOME

Average household income \$130,055



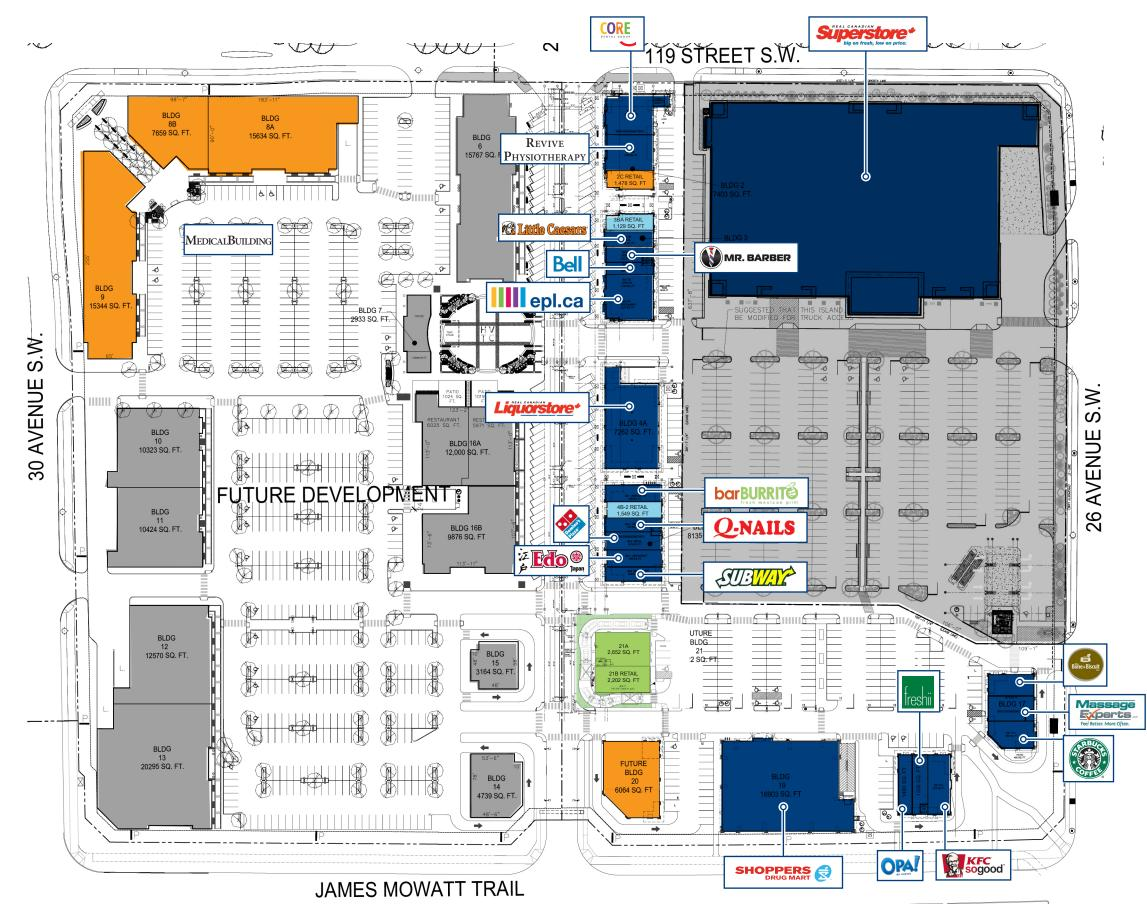
PROXIMITY TO SCHOOLS

Dr. Lila Fahlman K-9 2 MIN DRIVE (1KM)

St. Thomas Aquinas K-9 2 MIN DRIVE (1KM)

Donald R. Getty K-9 6 MIN DRIVE (3.8KM)







SW CORNER 30TH AVE & JAMES MOWATT TRAIL, EDMONTON, AB











Arlyn Stoik, Principal 780.429.7552 arlyn.stoik@avisonyoung.com Alison Hansen-Carlson, Associate 780.702.0692 alison.hansen-carlson@avisonyoung.com



Intelligent Real Estate Solutions



avisonyoung.com

©2018 Avison Young Real Estate Alberta Inc. All rights reserved.

The information contained herein was obtained from sources deemed to be reliable and is believed to be true; it has not been verified and as such, cannot be warranted nor form any part of any future contract. Date of publication: January 22, 2018